1. PLANNING PROPOSAL TO REZONE MUSWELLBROOK SHOWGROUND – LOT 22 DP 616590, LOT 10 DP 843828 & LOT 400 DP 578684, MAITLAND STREET, MUSWELLBROOK

The Section Leader - Planning and Development reports:

i) SYNOPSIS:

On 16 October 2009 Council received a planning proposal to rezone the Muswellbrook Showground site, identified as Lot 22 DP 616590, Lot 10 DP 843828 and Lot 400 DP 578684, from RE2 Private Recreation to a mix of B2 Local Centre and B5 Business Development.

ii) DATE OF REPORT: 2 December 2009

iii) REPORT:

Background

A request to rezone the subject land was submitted to Council on 23 June 2005. A preliminary assessment of the proposal was undertaken and the matter was subject of a report to the July 2005 Council meeting.

At the July 2005 meeting, Council resolved to support the rezoning of the site for a commercial and residential development.

In accordance with Council's decision the request was submitted to the Department of Infrastructure Planning and Natural Resources (as it was known then) in accordance with Section 54 of the Environmental Planning and Assessment Act, 1979.

This allowed Council to progress the matter by referring the request to relevant Government Agencies for consideration and comment.

The rezoning request was considered at the June 2006 Council meeting and it was resolved to defer consideration of the matter until the October 2006 Council meeting. This was to give the applicant enough time to address the issue of an alternate site for the Showground. The applicant advised that this date would not allow sufficient time to find an alternate site.

The request was reconsidered by Council at the October 2006 Council meeting which recommended that the request be deferred until March 2007. The applicant advised Council that this date would allow enough time to research an alternate site. The applicant subsequently provided Council with a design and location for the alternate showground site.

Council, at its meeting held on 12 March 2007 resolved to defer consideration of the proposed rezoning pending further advice from the applicant concerning the completion of legal arrangements to relocate the existing showground facilities to a site acceptable to Council.

In light of the commencement of various amendments to the Environmental Planning and Assessment Act 1979 on 1 July 2009 including the replacement of Draft LEPs with planning proposals and the introduction of gateway determinations under Section 56 of the Act, the original rezoning proposal was discontinued.

Description of Site and Locality

The subject site is identified as Lot 22 DP 616590, Lot 10 DP 843828 and Lot 400 DP 578684, Maitland Street, Muswellbrook. The site is located on the south western side of the New England Highway, approximately 1.5 kilometres from the Muswellbrook CBD (Post Offfice). The land contains the Muswellbrook Showground, vacant open space, rodeo arena, stockyards, various buildings and associated amenities.

The land is bounded by the New England Highway (Maitland Street) and a car sale yard to the northeast, Rutherford Road to the southeast, and the John Hunter Motel and vacant commercial land to the northwest. Development consents have recently been granted by Council for a bulky goods development, supermarket, specialty shops and subdivision on the adjoining vacant land to the northwest.

The site adjoins a single residential property, Brennan Park, Council's Indoor Sports Centre and part of Kamilaroi Street to the southwest. Brennan Park is currently the subject of a planning proposal to rezone the land to R1 General Residential to permit a future aged care facility.

Development further to the west and east of the site is comprised of low density residential development (comprised of single detached dwellings) located within an R1 General Residential Zone under the Muswellbrook LEP 2009.

Development further to the south, on the southern side of Rutherford Road is comprised of land zoned B2 under the Muswellbrook LEP 2009, which contains a shopping facility containing Coles and Aldi supermarkets, butchers, chemist, variety stores, Harvey Norman, bottle shop, fruit and vegetable retail and other minor retail uses.

Discussion

Part 1

Statement of the Objectives or Intended Outcomes of the proposed LEP

To alter the current zoning of the Muswellbrook Showground to a mix of B2 Local Centre and B5 Business Development Zones to enable future commercial development in the form of bulky goods, retail and shop-top housing.

Part 2

An Explanation of the Provisions that are to be included in the proposed LEP

Amendment of the Muswellbrook LEP 2009 Land Zoning Map in accordance with the proposed zoning map shown at Appendix C; and

Amendment of the Muswellbrook LEP 2009 Height Map in accordance with the proposed height map shown at Appendix D, which indicates a maximum permissible height of 13 metres on the subject land.

Amendment of the Muswellbrook LEP 2009 Floor Space Ratio Map in accordance with the proposed floor space ratio map, shown at Appendix E, which indicates a maximum permissible floor space ratio of 1:1 on the subject land.

Amendment of the Muswellbrook LEP 2009 Lot Size Map in accordance with the proposed lot size map, shown at Appendix F, which indicates no minimum lot size on the subject land.

Part 3

The Justification for those objectives, outcomes and provisions and the process for their implementation

Section A – Need for the planning proposal

The planning proposal is not the result of any strategic study or report.

The rationale for the proposal is that the existing site is no longer suitable for that originally intended due to land use conflicts. The showground has for many years been the subject of complaints for the various uses and activities which are undertaken on the site such as shows, rodeos, campdrafting and trotting. The costs of upkeep and operation of events are significant and the ground is fully funded by the Showground Society. The rezoning and development of the land will assist the Society in funding the construction of a new and more appropriately located showground facility.

The proponent has considered alternative options for the use and development of the land and the current planning proposal is considered to be the most appropriate use of the land given its attributes and constraints.

The proponent considers that the site is presently underutilised and is not providing the best possible benefit to the community. Muswellbrook does not currently have a bulky goods centre and there is an opportunity to utilise the subject site as a focus for bulky goods. Potential benefits to the local community include a boost to the local economy, increase in services available in a convenient location and creation of employment opportunities. Relocation of the showground activities to the outskirts of town with sufficient buffers to adverse impacts, will allow it to become a regional entertainment centre with similar economic and social benefits. This can only be achieved by raising funds through the development of the existing showground.

Section B – Relationship to strategic planning framework

There is no regional or sub regional strategy applicable to the Muswellbrook LGA.

The planning proposal is not inconsistent with Muswellbrook Shire Council's Community Strategic Plan.

The planning proposal is consistent with applicable State Environmental Planning Policies and Ministerial Directions (s. 117 directions). Each of the 117 directions is addressed in detail in the proponent's submission attached at Appendix A.

Section C – Environmental, social and economic impact

There is no likelihood that critical habitat or threatened species, populations or ecological communities, or their habitats, will be adversely affected as a result of the proposal.

Other likely environmental effects as a result of the planning proposal include potential impacts on stormwater quality and quantity entering Muscle Creek, traffic and flooding impacts. It is anticipated that these matters will be addressed by further studies and investigations following the initial gateway determination.

The planning proposal adequately addresses any social and economic effects and is not subject to any heritage controls.

Section D – State and Commonwealth Interests

There is adequate public infrastructure to service the planning proposal including water supply, sewage reticulation, electricity supply and telecommunication. However, augmentation and amplification of these services will be necessary to service future development/s on the site.

It is considered that existing roads, public transport, waste management and essential services have sufficient capacity or can be readily upgraded to service future development on the site.

No specific State or Commonwealth public authorities have been consulted at this stage.

Part 4 Community Consultation

The gateway determination will specify the community consultation that must be undertaken on the planning proposal. The consultation to this specific proposal will involve public exhibition for a period of 28 days.

In accordance with the Department of Planning's document 'A guide to preparing local environmental plans', community consultation is commenced by giving notice of the public exhibition of the planning proposal:

- in a newspaper that circulates in the area affected by the planning proposal;
- on the web-site of the Relevant Planning Authority (RPA); and
- · in writing to adjoining landowners.

The written notice will:

- Give a brief description of the objectives or intended outcomes of the planning proposal;
- Indicate the land affected by the planning proposal;
- State where and when the planning proposal can be inspected;

- Give the name and address of the RPA for the receipt of submissions;
- Indicate the last date for submissions.

During the exhibition period, the following material must be made available for inspection:

- The planning proposal, in the form approved for community consultation by the Director General of Planning;
- The gateway determination; and
- Any studies relied upon by the planning proposal.

Pursuant to Section 57(8) of the Environmental Planning and Assessment Act 1979, the community consultation is complete only when the RPA has considered any submissions made concerning the proposed LEP and the report of any public hearing into the proposed LEP.

Issues

As a result of consultation with Council staff a number of issues have been identified that are required to be addressed by the proponent prior to the proposal proceeding to public consultation stage. In this regard, it is recommended that the following studies and detailed investigations be prepared by the proponent and included in a revised proposal to be submitted to Council following the initial gateway determination:

Traffic Impact Assessment

The traffic impact assessment must provide some modelling of future development on the land and consider the relationship with and impacts on adjoining development and the surrounding road network.

Hydrological Assessment

As future development of the land is likely to result in significant changes to the existing drainage patterns and flows to Muscle Creek, it is considered that a detailed hydrological assessment of the site should be undertaken including a drainage strategy. Concerns have also been raised in relation to potential flooding of the subject land due to its proximity to Muscle Creek. As such a flood study is also warranted.

Infrastructure Servicing Strategy

Council's Community Infrastructure department has raised a number of issues with respect to future development of the site including sewer and water servicing, drainage, pedestrian linkages and road access. It is recommended that these matters be addressed by an infrastructure servicing strategy for the site.

Economic Impact Assessment

As the proposal may have a range of impacts on the local and regional economy, it is considered that an economic impact assessment should be prepared to address issues such as the supply of commercial land in Muswellbrook; alternative sites; impacts on existing commercial centres

and a cost/benefit analysis of future development of the site for bulky goods and retail development.

Preliminary Site Contamination Assessment

As the site has a long history of various activities and uses and contains evidence of past land filling, it is considered appropriate to require a preliminary site contamination assessment to be undertaken in accordance with State Environmental Planning Policy No. 55 – Remediation of Land.

Draft Development Control Plan and Staging Plan

Consideration should be given to staging the development of the land over 15-20 years to ensure that demand for bulky goods development can be met over a period of time. This could be facilitated through a site specific Development Control Plan that supports the rezoning proposal and guides future development of the land, as opposed to a master plan that would have little weight.

Investigation of Amalgamation with Adjoining Land

Consideration may need to be given to amalgamating the land with adjoining land to facilitate drainage and road access arrangements to improve permeability to and through the site. Details of the proposed land title arrangements would assist in considering the rezoning.

It is recommended that Council provide a more detailed brief to the proponent with respect to each of the required studies outlined above to ensure that each study addresses the specific issues raised by Council staff.

Various other concerns have been raised by Council staff in relation to the concept masterplan accompanying the planning proposal including:

- Zone interface impacts and potential land use conflicts;
- Integration with adjoining land, permeability and connectivity;
- The need for buildings to address highway frontage to ensure an attractive streetscape along the main transport route into Muswellbrook:
- Maintenance of some open space;
- The need for public transport links, cycleways, pedestrian links;
- Consideration of ESD principles, energy and water conservation;

It is considered appropriate that the above matters be addressed as part of a Draft Development Control Plan that supports the rezoning proposal.

In addition to the above, it is noted that concerns have been raised as to whether it is appropriate to rezone part of the showground site to B2 Local Centre given the current supply of B2 zoned land within Muswellbrook and the potential economic impacts on existing commercial centres, particularly the Muswellbrook CBD. In this regard, consideration may be given to amending the proposed B2 zone to R1 General Residential following the completion of further studies and investigations.

Conclusion

The showground site is strategically located on a major transport route (New England Highway) adjacent to an established residential area and a number of commercial developments. The showground has for many years been the subject of complaints for the various uses and activities which are undertaken on the site such as shows, rodeos, campdrafting and trotting. The rezoning of the land will enable uses that are more compatible with existing adjoining property uses to be undertaken with the consent of Council.

Subject to further investigations and studies being undertaken by the proponent, it is considered that Council is in a position to support the planning proposal to rezone the subject land from RE2 Private Recreation to a mix of B2 Local Centre and B5 Business Development.

Not Applicable iv) FINANCIAL IMPLICATIONS:

v) **POLICY IMPLICATIONS:** Not Applicable

MANAGEMENT PLAN IMPLICATIONS: vi) Not applicable

ACTION RECOMMENDED:

That the planning proposal to rezone Muswellbrook Showground, identified as Lot 22 DP 616590, Lot 10 DP 843828 and Lot 400 DP 578684, from RE2 Private Recreation to a mix of B2 Local Centre and B5 Business Development, be forwarded to the Minister for Planning pursuant to section 56 of the **Environmental Planning & Assessment Act 1979.**

Moved:	Seconded:
Report prepared by	Mat Pringle
Accepted for inclusion into Business Pa	per Chris Gidney

- Appendices A Planning Proposal for Muswellbrook Showground, prepared by HDB **Town Planning and Design**
 - **B Site Identification Map**
 - C Amendment of the Muswellbrook LEP 2009 Land Zoning Map
 - D Amendment of the Muswellbrook LEP 2009 Height Map
 - E Amendment of the Muswellbrook LEP 2009 Floor Space Ratio Map
 - F Amendment of the Muswellbrook LEP 2009 Lot Size Map

Cr J.A. Lecky	Cr J.M. Drayton
Cr M.R. Ogg	Cr M.G. Valantine
Cr G.J. Serhan	Cr C. Phelps
Cr S.J. Ward	Cr R.R. Butchard
Cr K.J. Portolan	Cr J.F. Risby
Cr B.N. Woodruff	Cr M.L. Rush

 $(\)$

Plauming Proposal 2009

Prepared for: The Upper Hunter Pastoral and Hyricultural Association

Planning Proposal

Por

Rezoning of Muswellbrook Showground

Prepared for

The Upper Hunter Pastoral and Agricultural Association

October 2009





TownParnings: Ossagn

Page 1 of 27

Document History and Status

-				
Reviewed	KN	NX		
Author	NW	MAN	2	
Issue Date		30.00.00	60.00	
Qty	1	٠	4	
Issued To Qty	HDB	HDB, John	Flood	
Revision	Draft	- C	<u> </u>	
enssi	-	,	٧	



or whole and/or use without the written permission from Hunter Development Brokerage Pty Ltd constitutes a breach of copyright. The document may only be used for the

purposes for which it was commissioned and in accordance with the Terms of Engagement for the commission. Any reference to the document must include the document in its entirety and also include reference to Hunter Development

Brokerage Pty Ltd.

All rights reserved. Hunter Development Brokerage Pty Ltd advises that this document and all information contained Copyright Act 1968. Reproduction of this document in part

© COPYRIGHT 2009 - HUNTER DEVELOPMENT

BROKERAGE PTY LTD

therein is protected by copyright under the Australian

Hunter Development Brokerage Pty Ltd

44 Church Street, Maitland NSW 2320

PO Box 40 Maitland NSW 2320

Tel: (02) 4933 6682, Fax: (02) 4933 6683, Email: admin@hdb.com.au

Printed:

G:\Jobs\2009\0951 - John Flood - Muswellbrook Showground\Publication 14/10/2009 John Flood File Reference: Applicant:

Mr. K. Nichols HDB Reference Number: HDB Project Manager:

DISCLAIMER:

This document is based on information available at the time and was prepared for a specific purpose. Any representation, statement, opinion or advice expressed or implied in this document is made in good faith, but on the basis that Hunter Development Brokerage Pty. Ltd., its agents or employees, are not liable (whether by reason of negligence, lack or care or otherwise) to any person and/or other legally recognised entity for any damage or loss whatsoever, which has occurred or may occur, in relation to that person and/or other legally recognised entity taking or not taking (as the case may be) action, in respect of any representation, statement or advice referred to in this document.

Persons and/or other legally recognised entities wishing to use any details provided in this document that may affect financial decisions are strongly urged to seek legal advice and contained herein this contained herein this contained herein this document.



(

\Box	Design
	RoningSI
I	TownPl

 $(\)$

(j

Muswellbrook Showground

1. INTRODUCTION

Planning Proposal seeks to alter the current zoning of the site from a RE2 Private Recreation to a mix of B2 Local Centre, and B5 Business Development Zones to more appropriately reflect the potential of the land to meet demand for commercial development in the long term – Refer to Council's correspondence dated 31st August 2009 attached in **Appendix A** of this report. HDB Town Planning & Design has been asked to prepare a Planning Proposal on behalf of Upper Hunter Pastoral and Agricultural Association (UHPAA) for the Muswellbrook Showground site, otherwise legally known as Lot 22 DP 616590, Lot 10 DP 843828 and Lot 400 DP 578684. The




Figure 1 - Aerial Photo of Site

 $(\ \)$

()

1.1 Background

For some time the UHPAA have been investigating ways of moving forward in assuring their continued operation into the future. Gradual changes to the agricultural industry over many years, has seen a decline in the importance of the former agricultural association. This has coincided with changes in the recreational habits of the community, leading to lower demand for usage of the Showground land.

The major asset of the Association is the current showground site (as shown in figure 1). When it was established many years ago, it was located on the edge of the town of Muswellbrook. The expansion of the urban areas of the town has significantly increased the potential for conflict between the operation of the showground and the expanded residential areas. There is a need to look at new opportunities for increasing the activities on the showground site, so it can be more viably utilized. The location of the showground is no longer suitable, as the surrounding residential areas are adversely affected by any expanded operation of the facility. Therefore, there is no opportunity for expansion of the current activities of the showground on this site. There is a need to investigate the relocation of the showground to a more appropriate site with adequate buffers to provide from a wider range of activities. To facilitate its relocation and to provide ongoing funding for the committee, alternative uses must be found for the existing site.

This planning proposal investigates the existing site, its constraints and the opportunities the site presents for future development (shown in figure 2). Based on the findings, a draft Concept Masterplan (shown as Figure 4) is proposed, and a change of the zoning of the land is being sought.



()

()




Figure 2 - Analysis



(

Muswellbrook Showground

2. OBJECTIVES

- To investigate the existing showground site and quantify its constraints and opportunities;
 - Investigate a suitable development option for the site;
- Establish high and best use for the site.
- Prepare a draft Concept Masterplan for the site;
- To provide documentation for Council's reference to support the intended introduction of B2 Local Centre and B5 Business Development zones over the existing site, to allow appropriate use of the site, given the location and growing conflict of uses between neighbouring properties and the existing showground usage as the town develops further;
- To produce a staging plan for development of the land over a 15 20 year period to ensure that demand for bulky goods development can be met over a period of time.

3. EXPLANATION OF THE PROVISIONS

Amendment of the Muswellbrook Local Environmental Plan (LEP) 2009 Land Zoning Map to integrate the proposed zones as shown in the zoning map illustrated in Figure 3. Amendment of the Muswellbrook LEP 2009 Floor Space Ratio Map to reflect the proposed new uses according to the proposed development on the existing showground site.

As advised by Council on 31st August 2009, a site specific Development Control Plan (DCP) will need to be produced for this development. Hunter Development Brokerage (HDB) will work in conjunction with Council to prepare this DCP should the Planning Proposal obtain approval.



LZM Legend

RUS

Cadastre

Roads

Figure 3 – Proposed Zones



()

Muswellbrook Showground

Figure 4 - Concept Masterplan



October 2009

EXISTING COMMERCIAL RETAIL

STAGE 3

STAGE 4

EXISTING

SHOP TOP HOUSING

ENTRY TO SITE

\$0,000 \$0,000 \$0,000

RUTHERFORDROAD

EXISTING GOLF COURSE

POSSIBLR FUTURE-AGED CARE FACILITY







(

Muswellbrook Showground

4. JUSTIFICATION

parking and an area of open space. The main entry to the site is via Rutherford Road, with a possible additional left in/ left out option to New England Highway. The Masterplan also identifies an option to extend access through to Thompson Street. To the south of the site on the existing park area, it east of the site is a commercial centre, to the west is a hotel and fast food restaurant. An area to the south of the entry on Rutherford Road has been designated as the Medical Centre site, to provide convenient access to residents of the area. An upgrade of the intersection at Rutherford Road and is also noted that this would be an ideal location to place an aged care facility. The proposal is in keeping with local surrounding land uses as to the As shown in Figure 4, the Concept Masterplan comprises of eleven (11) bulky good outlets, fourteen (14) shop-top housing, a medical centre, car New England Highway has recently commenced which will ease any traffic conflicts generated by the proposal.

4.1 Section A – Need for the Planning Proposal.

4.1.1 Is the planning proposal a result of any strategic study or report?

continued long term survival of this important regional facility and the events it hosts. It has been recognised that the existing site is no longer suitable for that originally intended due to land use conflicts. The current/ potential uses of the showground (e.g. entertainment, motor cross, rodeo and other special events) are receiving significant objections from surrounding neighbouring properties. The costs of upkeep and operation of events are significant and the ground is fully funded by the Showground Society. The rezoning and development of the land will The planning proposal is not a result of any strategic study or report. The proposal is in response to a need to look at options to ensure the assist the Society in funding the construction of a new and more appropriately located showground facility.

4.1.2 Is the planning proposal the best means of achieving the objectives or intended outcomes, or is there a better way?

Alternative options for the use and operation of the land have been considered. The current planning proposal is considered to be the best The land is currently privately owned and due to urban expansion, the existing use is no longer suitable for the site or surrounding area. means of achieving the desired outcomes. To allow viable future uses of the land, the zoning needs to be changed.

4.1.3 Is there a net community benefit?

The current site is presently underutilized and is not providing the best possible benefit to the community. As Muswellbrook currently does not have a bulky goods centre, there is an opportunity to utilize the subject site as a focus for bulky goods. Surrounding land uses consist of



development of this site for bulky goods and other uses would offer benefits to the community such as a boost in the local economy, increase town with sufficient buffers to avoid adverse impacts, will allow it to become a regional entertainment centre with similar economic and social services available in a convenient location and create employment opportunities. Relocation of the Showground activities to the outskirts of commercial and residential, but predominantly commercial directly adjacent to the site. The proposal to relocate the showground and benefits. This can only be achieved by raising funds through the development of the existing showground site.

4.2 Section B - Relationship to strategic planning framework.

4.2.1 Is the planning proposal consistent with the objectives and actions contained within the applicable regional or sub-regional strategy (including the Sydney Metropolitan strategy and exhibited draft strategies)?

There is currently no Regional Strategy in place that covers the Muswellbrook area.

4.2.2 Is the planning proposal consistent with the local council's Community Strategic Plan, or other local strategic plan?

Council does not currently have a relevant Community Strategic Plan.

4.2.3 Is the planning proposal consistent with applicable state environmental planning policies?

The Proposal is not inconsistent with current SEPP's as they relate to land zonings. The proposal is a commercial premise and is larger then 10,000 square metres in area, the proposal will be referred to the RTA as per Schedule 3 of the State Environmental Planning Policy (Infrastructure) 2007.

4.2.4 Is the planning proposal consistent with applicable Ministerial Directions (s.117 directions)?

This section addresses all relevant s.117 directions which are applicable to the subject site and its proposed use. It is considered that the development proposal will be submitted to Council for approval and not to the Joint Regional Planning Panel (JRPP)



()

()

I OCAL PLAN	LOCAL PLANNING DIRECTIONS	
Section 117(2)	Section 117(2) of the Environmental Planning and Assessment Act 1979	Comment
1. Employm	I. Employment and Resources	
1.1 Business and	Objectives	
Industrial Zones	(1) The objectives of this direction are to:	The concept plan includes
	(a) encourage employment growth in suitable locations,	a mix of land uses which
	(b) protect employment land in business and industrial zones, and	will provide basic services
	(c) support the viability of identified strategic centres.	for the future community.
	Where this direction applies	The size of the proposed
	(2) This direction applies to all councils.	bulky goods centre will not
	When this direction applies	_
	(3) This direction applies when a council prepares a draft LEP that affects land within an existing or proposed	commercial areas of
		Muswellbrook as this scale
	What a council must do if this direction applies	is not offered elsewhere.
	(4) A draft LEP shall:	The proposed
	(a) give effect to the objectives of this direction,	development will support
	(b) retain the areas and locations of existing business and industrial zones,	
	(c) not reduce the total potential floor space area for employment uses and related public services in	by providing additional
	business zones,	services to the population
	(d) not reduce the total potential floor space area for industrial uses in industrial zones, and	and encourage economic
	(e) ensure that proposed new employment areas are in accordance with a strategy that is approved by	growth.
	the Director-General of the Department of Flamming. Consistency	The future use of the land
	Commence of the commence of the former of this disortion only if countries and the Disorter General	tready of ai policy or
	(3) A drait LEP may be inconsistent with the terms of this direction only incount can satisfy the Director-General of the Director-General) that the	Masterolan is consistent
	provisions of the draft LEP that are inconsistent are:	with this direction. It will
	(a) justified by a strategy which:	assist in providing a
	(i) gives consideration to the objective of this direction, and	significant increase in the
	(ii) identities the land which is the subject of the draft LEP (if the draft LEP relates to a particular site or	bulky goo
	sites), and	employment land at
	(III) is approved by the Director-General of the Department of Planning, or (IV) instituted by the Carried Planning	Muswellbrook.
	(b) justilied by all ethylotiliental study (prepared in accordance with secucity of the Environmental righting) and Assessment Act 1979) which gives consideration to the objective of this direction or	
	(c) in accordance with the relevant Regional Strategy or Sub-Regional Strategy prepared by the Department of	
	Planning which gives consideration to the objective of this direction, or	
	(d) of minor significance.	



(_____)

()

1.9 Pura Zones	This direction does not apply as the cite is not situated in a rural zone	A/N
1.3 Mining, Petroleum Production and Extractive		N/A
1.4 Oyster Aquaculture	This direction does not apply as the proposal is of a commercial nature and not Oyster Aquaculture related.	N/A
2. Environ	2. Environment and Heritage	
2.1 C	Objective (1) The objective of this direction is to protect and conserve environmentally sensitive areas.	There are no areas of
ection		noted environmental
Zones ((2) This direction applies to all councils. When this direction applies	sensitivity.
	(3) This direction applies when a council prepares a draft LEP. What a council must do if this direction applies	
	(4) A draft LEP shall include provisions that facilitate the protection and conservation of environmentally sensitive	
	ands. (5) A draft LEP that applies to land within an existing environmental protection zone or land otherwise identified for	
Ψ <u>Ψ</u>	environmental protection purposes in a LEP shall not reduce the environmental protection standards that apply to the land (including by modifying any development standards or subdivision controls that apply to the land).	
	Consistency	
<u> </u>	(6) A draft LEP may be inconsistent with the terms of this direction only if council can satisfy the Director-General of the Department of Planning (or an officer of the Department nominated by the Director-General) that the provisions of	
±,	the draft LEP that are inconsistent are:	
	(a) justilied by a strategy which. (i) gives consideration to the objective of this direction, and	
	(ii) Identifies the land which is the subject of the draft LEP (if the draft LEP relates to a particular site of sites), and	
	(iii) is approved by the Director-General of the Department of Planning, or	
	(b) justified by an environmental study prepared in accordance with section of the <i>Environmental rianning and</i> Assess <i>ment Act 1979</i> which gives consideration to the objective of this direction, or	
	(c) in accordance with the relevant Regional Strategy or Sub-Regional Strategy prepared by the Department of	
	Planning which gives consideration to the objective of this direction, or (d) of minor significance.	THE STREET OF TH



This direction does not apply as no heritage listed areas are listed on this site according to Muswellbrook City Council's LEP 2009. This direction does not apply as the proposal is commercial based and the proposed use does not involve a recreation vehicle area. If the objectives of this direction are: (1) The objectives of this direction are: (2) The objectives of this direction are: (3) to make efficient use of existing infrastructure and services and ensure that new housing needs, (b) to make efficient use of existing infrastructure and services and ensure that new housing has appropriate access to infrastructure and services, and (3) to make efficient use of existing infrastructure and services and ensure that new housing has appropriate access to infrastructure and services, and (5) to minimise the impact of residential development on the environment and resource lands. Where this direction applies (2) This direction applies to all councils. Where this direction applies to all councils. What this direction applies are an existing or proposed residential zone (including the alteration of any existing residential zone boundary). (3) This direction applies when a council prepares a draft LEP that affects land within: (4) an existing or proposed residential zone (including the alteration of any existing market, and increase and costions available in the housing market, and (c) make more efficient use of existing infrastructure and services, and (b) make more efficient use of existing infrastructure and services, and (c) make more efficient use of existing infrastructure and services, and (c) make more efficient use of existing infrastructure and services, and (d) be of good design. (a) Adraft LEP shall, in relation to land to which this direction applies: (a) be of good design. (b) not contain provisions which will reduce the permissible residential development on the urban fringe, and consistency will be objected the construction of this direction applies: (b) A draft LEP may be inconsistent with the	2.2 Coastal Protection	This direction does not apply as the site is not within a coastal area.	N/A
This direction does not apply as the proposal is commercial based and the proposed use does not involve a recreation vehicle area. 194. Infrastructure and Urban Development Objectives (1) The objectives of this direction are: (1) The objectives of this direction are: (1) The objectives of this direction are: (2) The objectives of this direction applies to a variety and choice of housing types to provide for existing and future housing needs, (1) to make efficient use of existing infrastructure and services and ensure that new housing has appropriate access to infrastructure and services, and (1) to make efficient use of existing infrastructure and services, and (2) This direction applies to all councils. Where this direction applies to all councils. What a council must contribute and services and within: (2) This direction applies when a council prepares a draft LEP that affects land within: (3) any other zone in which significant residential development is permitted or proposed to be permitted. (4) A draft LEP shall include provisions that encourage the provision of housing market, and (b) any other zone in which significant and eservices, and (c) need must do if this direction applies (d) A draft LEP shall include provisions that encourage the provision available in the housing market, and (c) reduce the consumption of land for housing and associated urban development on the urban fringe, and (c) reduce the consumption of land for housing and associated urban development on the urban fringe, and (d) be of good design. (5) A draft LEP shall in relation to land to which this direction applies and observed to service it), and (c) reduce the consumption of land for housing and associated urban development on the urban fringe, and (e) be of good design. (b) A draft LEP shall in relation which this direction only if council can satisfy the Director-General of the consistent with the terms of this direction only if council can satisfy the Director-General of	2.3 Heritage Conservation	This direction does not apply as no heritage listed areas are listed on this site according to Muswellbrook City Council's LEP 2009.	N/A
 19, Infrastructure and Urban Development Objectives (1) The objectives (1) The objectives (1) The objectives of this direction are: (a) to encourage a variety and choice of housing types to provide for existing and future housing needs, (b) to make efficient use of existing infrastructure and services and ensure that new housing has appropriate access to infrastructure and services, and (c) to minimise the impact of residential development on the environment and resource lands. Where this direction applies (c) to minimise the impact of residential development on the environment and resource lands. Where this direction applies (2) This direction applies to all councils. When this direction applies when a council prepares a draft LEP that affects land within: (a) an existing or proposed residential zone (including the alteration of any existing residential zone boundary). (b) any other zone in which significant residential development is permitted or proposed to be permitted. What a council must do if this direction applies (c) any other zone in which significant residential development in the housing market, and (c) reduce the consumption of land for housing and associated urban development on the urban fringe, and (c) reduce the consumption of land for housing and associated urban development on the urban fringe, and (c) reduce the consumption of land for housing and associated urban development on the urban fringe, and (c) reduce the consumption of land for housing and associated urban development on the urban fringe, and (c) reduce the consumption of land for housing and associated urban development on the urban fringe, arrangements satisfactory to the council, or other appropriate authority, have been made to service it), and (b) not contain provisions which will reduce the permissible residential density of land. Consistency (6) A draft LEP may be inconsistent with the terms of this direction only if council car satisfy the Director-General of 	2.4 Recreation Vehicle Areas	This direction does not apply as the proposal is commercial based and the proposed use does not involve a recreation vehicle area.	N/A
Objectives (1) The objectives of this direction are: (a) to encourage a variety and choice of housing types to provide for existing and future housing needs, (b) to make efficient use of existing infrastructure and services and ensure that new housing has appropriate access to infrastructure and services, and (c) to minimise the impact of residential development on the environment and resource lands. Where this direction applies to all councils. When this direction applies to all councils. When this direction applies when a council prepares a draft LEP that affects land within: (3) This direction applies when a council prepares a draft LEP that affects land within: (b) an existing or proposed residential zone (including the alteration of any existing residential zone boundary). (c) any other zone in which significant residential development is permitted or proposed to be permitted. What a council must do if this direction applies (d) A draft LEP shall include provisions that encourage the provision of housing that will: (e) make more efficient use of existing infrastructure and services, and (f) make more efficient use of existing infrastructure and services, and (g) be of good design. (g) A draft LEP shall, in relation to land to which this direction applies: (g) A draft LEP shall, in relation to land to which this direction applies: (g) A draft LEP shall, in relation to land to which this direction applies: (g) A draft LEP may be inconsistent with the terms of this direction only if council can satisfy the Director-General of	3. Housin	Urban	
	3.1 Residential Zones	Objectives (1) The objectives of this direction are: (a) to encourage a variety and choice of housing types to provide for existing and future housing needs, (a) to encourage a variety and choice of housing types to provide for existing and future housing needs, (b) to make efficient use of existing infrastructure and services and ensure that new housing has appropriate access to infrastructure and services, and (c) to minimise the impact of residential development on the environment and resource lands. Where this direction applies (2) This direction applies to all councils. When this direction applies when a council prepares a draft LEP that affects land within: (a) an existing or proposed residential zone (including the alteration of any existing residential zone boundary). (b) any other zone in which significant residential development is permitted or proposed to be permitted. What a council must do if this direction applies (b) any other zone in which significant residential development is permitted or proposed to be permitted. (c) any other zone in which significant residential development is not permitted until land is adequately serviced (or arrangements satisfactory to the council, or other appropriate authority, have been made to service it), and (b) be of good design. (c) A draft LEP shall, in relation to land to which this direction applies: (a) contain a requirement that residential development is not permitted until land is adequately service (i), and (i) be of good design. (c) acratice are consistent with the terms of this direction only if council can satisfy the Director-General of (b) A draft LEP may be inconsistent with the terms of this direction only if council can satisfy the Director-General of	The Concept Masterplan proposes a small amount of residential development in the form of shop-top housing as mixed use within the B2 zone. The Masterplan provides an opportunity for the creation of fully serviced and socially supported affordable housing option in this area. The concept plan meets the objectives of this direction.



()

Muswellbrook Showground

A CONTRACTOR OF THE PERSON OF	T 17 17 17 17 17 17 17 17 17 17 17 17 17	A purpose of the second
	of the draft LEP that are inconsistent are: (a) justified by a strategy which: (i) gives consideration to the objective of this direction, and (ii) identifies the land which is the subject of the draft LEP (if the draft LEP relates to a particular site or sites), and	
	(iii) is approved by the Director-General of the Department of Planning, or (b) justified by an environmental study prepared in accordance with section 57 of the <i>Environmental Planning and Assessment Act 1979</i> which gives consideration to the objective of this direction, or	
	(c) in accordance with the relevant Regional Strategy or Sub-Regional Strategy prepared by the Department of Planning which gives consideration to the objective of this direction, or (d) of minor significance.	
3.2 Caravan	This direction does not apply as the proposal is commercial based and does not involve any Caravan Parks or	N/A
Manufactured Home Estates	ואמוחומלווול באמלט.	
3.3 Home	Objective	
Occupations	(1) The objective of this direction is to encourage the carrying out of low-impact small businesses in dwelling houses.	N/A
	Where this direction applies	
	(2) This direction applies to all councils.	
	(3) This direction applies when a council prepares a draft LEP.	
	what a council must do it this direction applies (4) Draft LEPs shall permit home occupations to be carried out in dwelling houses without the need for development	
	consent.	
	Consistency	
	(5) A draft LEP may be inconsistent with the terms of this direction only if council can satisfy the Director-General of the Department to Department of the Department nominated by the Director-General) that the provisions	
	or the draft LEP that are inconsistent with the terms of this direction are of minor significance.	
3.4 Integrating Land Use and	Objective (1) The objective of this direction is to ensure that urban structures, building forms, land use locations, development	The subject site fronts the
Transport	designs, subdivision and street layouts achieve the following planning objectives:	New England Highway
	(a) improving access to nousing, jobs and services by walking, cycling and public transport, and	which is the major link from
	(b) increasing the choice of available transport and reducing dependence on cars, and	Muswellbrook to the Lower
	(c) reducing travel demand including the number of trips generated by development and the distances	
	travelled, especially by car, and while promition of multiplant and transfer of multiplant and	Scone and Queensland
	(d) supporting the efficient and viable operation of public transport services, and	ound). It is
	(e) providing for the embert movement of height.	located within close



()

(·)

	THE PERSON NAMED AND ADDRESS OF THE PERSON NAMED AND ADDRESS O	
	Where this direction applies (2) This direction applies to all councils.	proximity to the existing commercial/ retail areas
	When this direction applies	8
	(3) This direction applies when a council prepares a draft LEP that creates, alters or removes a zone or a provision	
	relating to urban land, including land zoned for residential, business, industrial, village or tourist purposes.	transport infrastructure
	(4) A draft LEP shall locate zones for urban purposes and include provisions that give effect to and are consistent	direction.
	with the aims, objectives and principles of:	
	(a) Improving Transport Choice – Guidelines for pianning and development (DUAP 2001), and (b) The Right Place for Business and Services – Planning Policy (DUAP 2001).	plans for the site make
	Consistency	
	(5) A draft LEP may be inconsistent with the terms of this direction only if council can satisfy the Director-General of	paths and connectivity to existing pathways external
	of the draft are inconsistent are:	to the site.
	(a) Justined by a strategy which:	
	(i) gives consideration to the objective of this direction, and(ii) identifies the land which is the subject of the draft LEP (if the draft LEP relates to a particular site	objective of this direction.
	or sites), and	
	(iii) is approved by the Director-General of the Department of Planning, or	
	 (b) justified by an environmental study prepared in accordance with section 57 of the Environmental Planning and Assessment Act 1979 which gives consideration to the objective of this direction, or 	
	(c) in accordance with the relevant Regional Strategy or Sub-Regional Strategy prepared by the Department	
	of Planning which gives consideration to the objective of this direction, or (d) of minor significance.	
3.5	This direction does not apply as the site is not located within close proximity to an Aerodrome.	N/A
Development		
Near Licensed Aerodromes		
4 Hazard	and Risk	
4.1 Acid		N/A
Sulfate Soils		
4.2 Mine	This direction does not apply as the site is not noted as being in a land subsidence area according to correspondence	N/A
Subsidence	from the Mine Subsidence Board dated 30 th April 2003.	
and Unstable		
Land		



pper Hunter Pastoral and Agricultural Association	
Agricultural	
and	
astoral	
Hunter	
pper	

4.4 Planning T for Bushfire is Protection	This direction does not apply as the site is not noted as being Flood Prone according to s149 certificate No. 4411 issued by council, dated 29.08.03	Į.
	This direction does not apply as the site is not noted as being Bushfire Prone according to s149 certificate No. 4411 issued by council, dated 29.08.03	N/A
5. Regional Planning	Il Planning	
_	No directions in this section apply to the subject site or its proposed uses	N/A
6. Local Pla	Plan Making	
and Referral Requirements	Objective of this direction is to ensure that LEP provisions encourage the efficient and appropriate assessment of development. Where this direction applies (2) This direction applies to all councils.	The Concept Masterplan has been prepared to allow the Minister to consider the site for Re-zoning to allow
	when this direction applies (3) This direction applies when a council prepares a draft LEP. What a council must do if this direction applies	It is considered that the
	 (4) A draft LEP shall: (a) minimise the inclusion of provisions that require the concurrence, consultation or referral of development applications to a Minister or public authority, and (b) not contain provisions requiring concurrence, consultation or referral of a Minister or public authority 	proposal will be submitted to Council for approval.
	unless the council has obtained the approval of: (i) the appropriate Minister or public authority, and (ii) the Director-General of the Department of Planning (or an officer of the Department nominated by the Director-General), prior to a certificate under section 65 of the Act being issued, and	
	 (c) not identify development as designated development unless the council: (i) can satisfy the Director-General of the Department of Planning (or an officer of the Department nominated by the Director-General) that the class of development is likely to have a significant impact on the environment, and 	
	(ii) has obtained the approval of the Director-General of the Department of Planning (or an officer of the Department nominated by the Director-General) prior to a certificate being issued under section 65 of the Environmental Planning and Assessment Act 1979.	
	Consistency (5) A draft LEP must be substantially consistent with the terms of this direction.	
6.2 Reserving Land for	Objectives (1) The objectives of this direction are:	The Concept Masterplan allocates land for both



Public	(a) to facilitate the provision of public services and facilities by reserving land for public purposes, and	pue abeus uand
Purposes	the removal of	unity use but
	for acquisition.	adjacent to existing
	Where this direction applies	sporting facilities that fulfill
	(2) This direction applies to all councils.	the needs of the
	When this direction applies	community.
	(3) This direction applies when a council prepares a draft LEP.	•
	What a council must do if this direction applies	The proposal meets the
	(4) A draft LEP shall not create, alter or reduce existing zonings or reservations of land for public purposes without	objectives of this direction.
	the approval of the relevant public authority and the Director-General of the Department of Planning (or an officer of	
	ure Department normitated by the Director-Gerheral). (5) When a Minister or public authority requests a council to researe land for a public purpose in a draft 1 ED and the	
	(v) when a minimister of public activity requests a council to less we raind for a public purpose in a diant terr and the land would be required to be acquired under Division 3 of Part 2 of the Land Acquisition (Just Terms Compensation)	
	Act 1991, the council shall:	
	(a) reserve the land in accordance with the request, and	
	(b) include the land in a zone appropriate to its intended future use or a zone advised by the Director-	
	General of the Department of Planning (or an officer of the Department nominated by the Director-General),	
	and	
	(c) identify the relevant acquiring authority for the land.	
	(6) When a Minister or public authority requests a council to include provisions in a draft LEP relating to the use of	
	any land reserved for a public purpose before that land is acquired, the council shall:	
	(a) include the requested provisions, or	
	(b) take such other action as advised by the Director-General of the Department of Planning (or an officer of	
	the Department nominated by the Director-General) with respect to the use of the land before it is acquired.	
	(7) When a Minister or public authority requests a council to include provisions in a draft LEP to rezone and/or	
	remove a reservation of any land that is reserved for public purposes because the land is no longer designated by	
	that public authority for acquisition, the council shall rezone and/or remove the relevant reservation in accordance	
	with the request.	
	Consistency	
	(8) A draft LEP may be inconsistent with the terms of this direction only if council can satisfy the Director-General of	
	the Department of Planning (or an officer of the Department nominated by the Director-General) that:	
	(c) with respect to a request referred to in paragraph (7), that further information is required	
	before appropriate planning controls for the land can be determined, or	
	(d) the provisions of the draft LEP that are inconsistent with the terms of this direction are of minor	
	significance,	
6.3 Site	This direction does not apply as there are currently no site specific provisions relating to the subject site. However	N/A
Specific	Hunter Development Brokerage (HDB) is willing to work with council to produce a site specific DCP to regulate this	***************************************
Provisions	Site,	



4.3 Section C - Environmental, social and economic impact.

4.3.1 Is there any likelihood that critical habitat or threatened species, populations or ecological communities, or their habitats, will be adversely affected as a result of the proposal?

The site is predominantly cleared and there will be no significant impact on flora and fauna as a result of future development on the subject

4.3.2 Are there any other likely environmental effects as a result of the planning proposal and how are they proposed to be managed?

within 200m of the south - eastern corner of the site. Runoff generally finds it way to the north- eastern quarter of the site and then into Muscle Creek via informal and formal drains. In turn Muscle Creek drains to the Hunter River to the north. The site is also affected to some extent by runoff from the adjoining park to the west and in extreme flood events, across Rutherford Road from land to the south. However the subject The site eventually flows into Muscle Creek, which is located approximately 400m east of the site. Muscle Creek meanders and comes to site is not shown as being flood affected land on Muswellbrook Council's Flood Maps. Future development of the subject site will have to ensure that drainage to Muscle Creek is treated in an acceptable manner.

apply. Subject to appropriate engineering measures in the detailed design phase, it is considered that the site is suitable for development. Proper assessment of stormwater detention and treatment to meet current accepted standards at the development application stage will

A Phase 1 audit carried out by ERM found the site is not constrained by contamination.

The site is not indicated as being in a bushfire threatened area.

4.3.3 How has the planning proposal adequately addressed any social and economic effects?

Below are some relevant extracts from preliminary studies on the subject site. These studies will be updated accordingly post initial support of the Planning Proposal as per the guidelines in NSW Government, Department of Planning document titled "A guide to preparing Planning Proposals", or the requirements of the Director General as advised.



mining, and extractive industries and urban and rural settlement. The Upper Hunter Regional population has grown steadily since the post war The Upper Hunter Region of New South Wales is an area of significant economic and employment generating activities including agriculture, period with a population of 53, 353. (statistics from www.abs.gov.au)

The economy of Muswellbrook Shire is diverse, ranging from agriculture to power generation and coal mining. The latter have had a cyclical impact on the development of Muswellbrook Shire since the 1980's, however the wide economic base to the region has insulated it to some degree from economic downturn.

In relation to commercial centres in the Muswellbrook area, it is considered that there are two areas. The primary (3(a) General Business Muswellbrook Marketplace. The recent re-development of the Muswellbrook Marketplace now defines the centre as a district commercial zone) area is the Muswellbrook Central Business District, which is primarily located along the full length of Bridge Street and includes centre, serving a catchment of between 15,000 – 30,000 persons. There is an area zoned 3 (a) General Business Zone on the southern side of Rutherford Road, diagonally across from the subject site. This site contains a Neighbourhood Shopping Centre and has recently been redeveloped and has permissible uses for commercial and retail.

There are also isolated smaller pockets of 3(b) Special Business Zoned land to the north, east and south of the site.

While there are several stores in the Muswellbrook area that carry bulky goods (i.e. furniture, white goods and other home wares) as part of their general product range, there are no specialised bulky goods centres located in the Muswellbrook area.

nearest bulky goods centre servicing the Upper Hunter market. However this is located some 100km (or 1.5 hours) by road to the south east bulky goods and is located some 90km (or 1.25 hours) by road south east of the proposed location. Green Hills East Maitland is the other The closest regional shopping centre, specializing in bulky goods, is the Hunter Supa Centre at Rutherford, which contains 20,000sqm of of the subject site. Consequently a significant proportion of household expenditure is inevitably lost outside the Muswellbrook LGA.

established commercial centres. It is also considered that the established centres will maintain their current community services role as these provide convenience shopping. It is therefore considered that the development as proposed will not have a negative impact on the already centre will sewrvice a regional catchment area. Due to the size and complexity of Regional centres, these types of establishments do not It is considered that the re-development of the Muswellbrook Showground site into a large Bulky Goods Commercial/ Employment Zone are not proposed for the re-development of the subject site.



4.4 Section D – State and Commonwealth interest.

4.4.1 Is there adequate public infrastructure for the planning proposal?

The water supply authority in Muswellbrook is Muswellbrook Council. Plans forwarded by Council indicate that water supply is available to the subject site via a 100mm PVC main on the eastern side of New England Highway. In addition, a 375mm asbestos cement main is located in the frontage along Rutherford Road. Any future development of this site would require the preparation of a water and service strategy. Services are available and can be extended to the site.

pumping station, which discharges into the Council main on the eastern side of the New England Highway. Future development of this site will Muswellbrook Council is also the responsible authority for sewage augmentation within the area. The subject site is not directly connected to the existing gravity sewerage scheme. Three buildings on the north-eastern section of the site drain through the motel into a small sewage require further investigation in respect to the extension of the existing sewerage scheme.

sewerage scheme to accept reasonable flows created by this site. The location of the pump station will be assessed in conjunction with further It is noted that with the construction of a sewage pumping station, the site can be drained and there is available capacity within the existing detailed design. A water and sewerage strategy will be submitted to Council for consideration.

Telecommunication services are available to the site via New England Highway and Rutherford Roads. Amplification to the site will be required, subject to Development Application. Former correspondence with Energy Australia has highlighted the need for amplification. This will be achieved by an extension of high voltage lines to kiosks placed throughout the site, design of which will be carried out once loadings are determined

A previous Traffic Impact Assessment was undertaken for the site based on 53,000sqm of development coupled with 50 townhouses. Findings were as follows:

From the study, it is concluded that there will be minimal traffic impacts associated with the proposed development and there will be minimal increases in delays and congestion on the local road network. The new traffic signals at the intersection of The New England Highway and Rutherford Road can accommodate the additional flows generated by the development.

Previous correspondence from the RTA also states:

The RTA have no objections to the proposed rezoning provided the LEP amendment requires the provision of traffic and transport infrastructure for any proposed development of the site, to the satisfaction of the RTA and Council.



(

Muswellbrook Showground

Updated and further studies will be completed upon request once the proposal has passed the initial 'Gateway' process.

4.4.2 What are the views of State and Commonwealth public authorities consulted in accordance with the gateway determination?

To date there have been no views from the State or Commonwealth public authorities as the proposal is a local matter.

5. COMMUNITY CONSULTATION

Other than consultation with the Showground Trust Committee members and selected Council staff, there has been no formal community consultation. Community consultation requirements will be adhered to as per the guidelines by Department of Planning, (i.e. after second gateway approval, and formal consultation with authorities). It is also noted that the Upper Hunter Pastoral Agricultural Association is a "Private Community Based Body".



October 2009

()

APPENDIX A – COUNCIL CORRESPONDENCE





Singlettern Jacob et del 151 Mr M Pringle Present Our recentrate (02) 6549 3860 Vont singletere 520,000

31 August 2009

HDB Town Planning and Design PO Box 40 MAITLAND NSW 2320

Attention: Kerry Nichols

15/50/15/

Dear Sir

RE: Rezoning Application - Muswellbrook Showground, Lot 22 DP 616590, Lot 10 DP 843828 and Lot 400 DP 578684

I refer to your draft planning proposal for the Muswellbrook Showground received by Council on 13 August 2009.

Council staff have reviewed the draft proposal and concept plan and wish to make the following comments:

- The proposal incorrectly references Lot 2 DP 616590. The correct property title is Lot 22 DP 616590.
- Concerns are raised in relation to the proposed zoning of the site as B2 Local Centre. In this regard, it is considered that B5 Business Development would be a more appropriate zoning to reflect the proposed future use of the land for bulky goods retail development and to differentiate the land from the existing commercial centres of Muswellbrook that are currently zoned B2 Local Centre. It is noted that the Department of Planning's LEP Practice Note PN 06-002 recommends the application of the B5 zone to locations that are located close to existing or proposed centres, and which will support (and not detract from) the viability of those centres. The provision of additional B2 zoned land could have significant adverse impacts on the viability of the existing commercial centres of Muswellbrook.
- Consideration may need to be given to amalgamating the land with adjoining land to facilitate drainage and road access arrangements to improve permeability to and through the site. Details of the proposed land title arrangements would assist in considering the rezoning.
- 4. Consideration should be given to staging the development of the land over 15-20 years to ensure that demand for bulky goods development can be met over a period of time. This could be facilitated through a site specific Development Control Plan that supports the rezoning proposal and guides future development of the land, as opposed to a master plan that would have little weight.

- The identified pedestrian links should be extended to ensure greater permeability through the site and allow better integration with surrounding land in consultation with Council's draft pedestrian and cycleway plan.
- 6. Further information is required in relation to the method of drainage of the proposed drainage basins in the northwestern corner of the site (particularly the identification of possible overland flow paths and catchments) as this could significantly affect the development potential of the land.
- It is noted that the traffic lights at the intersection of Rutherford Road and the New England Highway have been installed and are now operational. Therefore, Figure 2 – Analysis should be updated accordingly.
- The list of objectives should be expanded to include:-
- Facilitate/ guide future staged development of the land.
- Based on the previous comments at point 2 above, further detail and justification for another supermarket site in Muswellbrook should be provided in support of the proposal.
- 10. Section 4.2 B should discuss whether there is any intention to refer this matter to a JRPP on the part of the applicant.
- 11. The Information provided in the extracts from a previous report on the subject site in Section 4.3.3 (page 20) contains inaccuracies and/or outdated information. In particular, the regional population (Upper Hunter) as a percentage of the state population (10%) appears to be overestimated and the reference to the closest regional bulky goods shopping centre at Green Hills East Maitland is now outdated with the Rutherford bulky goods shopping centre now the closest regional centre to Muswellbrook. It is considered that this information should be updated to accurately address the social and economic effects of the planning proposal.

I trust the above comments will be of assistance.

Should you have any questions or wish to discuss the above matters, please do not hesitate to contact me on 6549 3860.

Yours faithfully

A MATHEW PRINGLE

SECTION LEADER - PLANNING AND DEVELOPMENT

()

()

	Actions to Council Correspondence	The state of the s
	Council Comments	Action Taken
7	The Proposal incorrectly references Lot 2 DP 616590. The Correct property title is Lot 22 DP 646590	Report has been amended to reflect correct property title.
2	Concerns are raised in relation to the proposed zoning of the site as B2 Local Centre. In this regard, it is considered that B5 Business Development would be a more appropriate zoning to reflect the proposed future use of the land from the existing commercial centres of Muswellbrook that are currently zoned B2 Local Centre. It is noted that the department of Planning's LEP Practice Note PN 06-002 recommends the application of the B5 zone to locations that are located close to existing or proposed centres, and which will support (and not detract from) the viability of those centres. The provision of additional B2 zoned land could have significant adverse impacts on the viability of the existing commercial centres of Muswellbrook.	Zoning Plan amended to indicate B5 Business Development zone for Bulky Goods and part B2 for other mixed uses to include medical uses, shops, and shop top housing.
ဧ	Consideration may need to be given to amalgamating the land with adjoining land to facilitate drainage and road access arrangements to improve permeability to and through the site. Details of the proposed land title arrangements would assist in considering the rezoning.	When we have indication of Council support, further investigation can be undertaken with adjoining property owners.
4	Consideration should be given to staging the development of the land over 15 - 20 years to ensure that demand for bulky goods development can be met over a period of time. This could be facilitated through a site specific Development Control Plan that supports the rezoning proposal and guides future development of the land, as opposed to a master plan that would have little weight.	Indicative Staging Plan prepared and inserted into Planning Proposal. Part 3. Explanation of Provisions explains future actions to be taken in regards to preparing a site specific DCP
5	The identified pedestrian links should be extended to ensure greater permeability through the site and allow better integration with surrounding land in consultation with Council's draft pedestrian and cycleway plan.	Although indicative cycleways are shown on the plan, these will have to be firmed up in the DCP to be produced at a later time.



All information in this section has been checked and updated accordingly.

be updated to accurately address the social and economic effects of

the planning proposal.

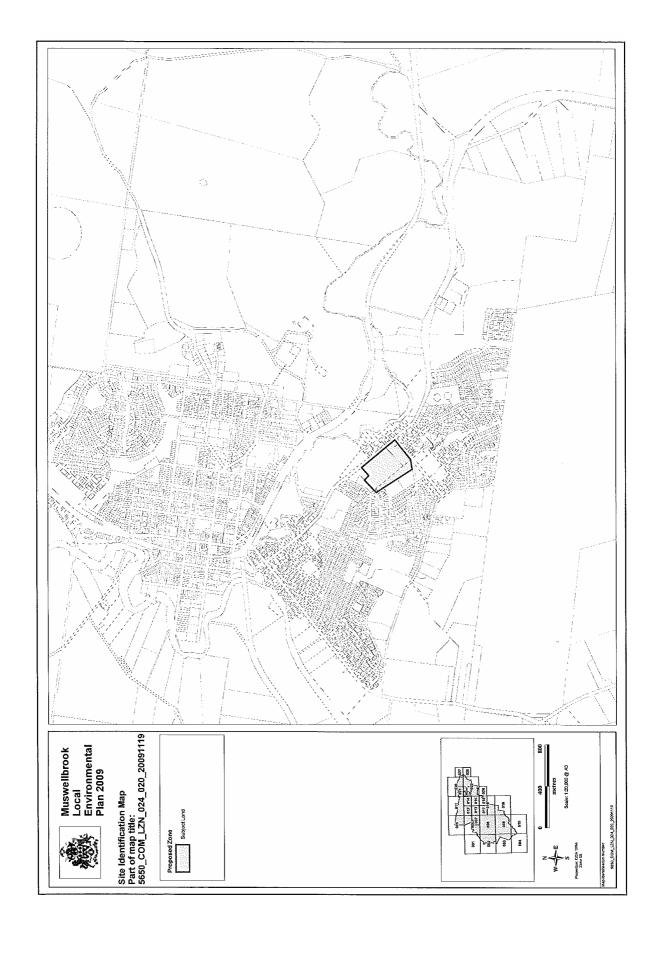
디

Muswellbrook Showground

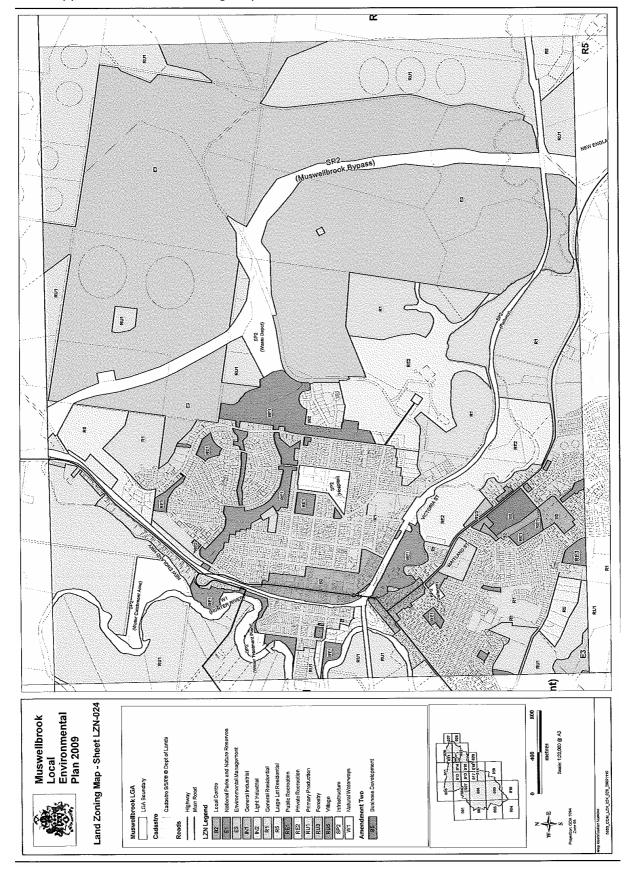
October 2009

9	Further information is required in relation to the method of the proposed drainage basins in the northwestern corner of the site (particularly the identification of possible overland flow paths and catchments) as this could significantly affect the development potential of the land.	In guidelines to Planning Proposal it states not to do any detailed reports until the proposal has past the first "Gateway". No further information has been included within this proposal but further studies will be supplied at a later time when we have an indication of support for the rezoning.
7	It is noted the traffic lights at the intersection of Rutherford Road and the New England Highway have been installed and are now operational. Therefore Figure 2 - Analysis should be updated accordingly.	Figure 2 - Analysis has been updated to reflect the existing traffic lights.
∞	The list of objectives should be expanded to include: Facilitate/ Guide future staged development of the land	Objectives have been updated.
6	Based on the previous comments at point 2 above, further detail and justification for another supermarket site in Muswellbrook should be provided in support of the proposal.	The Supermarket has been deleted from the masterplan
10	Section 4.2 B should discuss whether there is any intention to refer this matter to a JRPP on the part of the applicant	Section 6.1 refers to the proposal being submitted to Council for approval and not to the JRPP.
	The information provided in the extracts from a previous report on the subject site in Section 4.3.3 contains inaccuracies and/or outdated information. In particular, the regional population (Upper Hunter) as a percentage of the state population (10%) appears to be overestimated and the reference to the closest regional bulky goods shopping centre at Green Hills East Mailtand is now outdated with the Rutherford bulky goods shopping centre now the closest regional centre to Muswellbrook. It is considered that this information should	





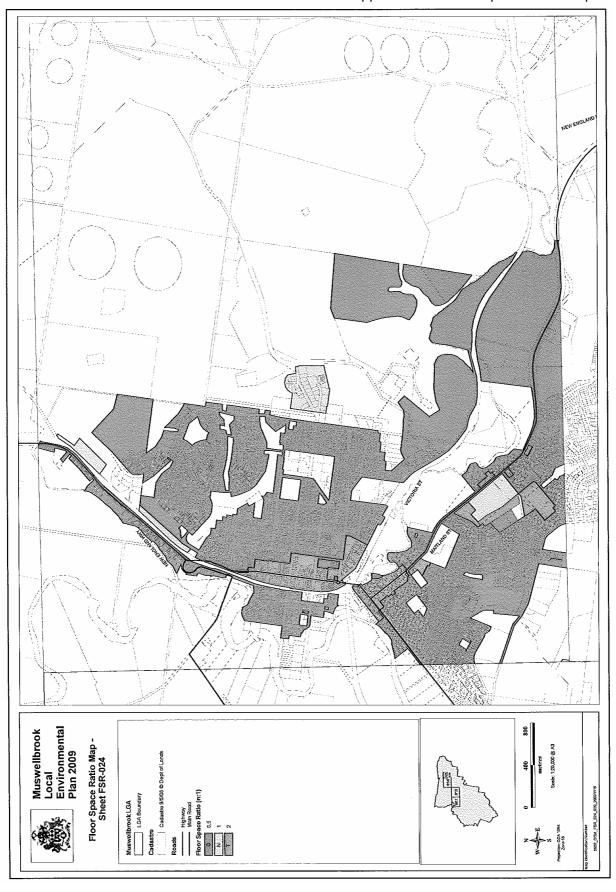
Appendix C - Land Zoning Map



Appendix D - Height Map



Appendix E – Floor Space Ratio Map



Appendix F – Lot Size Map

